Airport Coordination Australia (ACA)





	Head Coordinator					
Name	Ernst J. Krolke					
Title	Chief Executive Officer					
Affiliation	Airport Coordination Australia					
Address PO Box 3047, Sydney International Airport, NSW 2020						
TEL	+61 2 9313 5469					
FAX	+61 2 9313 4210					
E-mail	ejkrolke@coordaus.com.au					

	Airport Name	Code	TTY	E-mail	Web Site
Level 3	Adelaide	ADL	HDQACXH	slots@coordaus.com.au	www.coordaus.com.au
	Brisbane	BNE	HDQACXH	slots@coordaus.com.au	www.coordaus.com.au
	Cairns	CNS	HDQACXH	slots@coordaus.com.au	www.coordaus.com.au
	Darwin	DRW	HDQACXH	slots@coordaus.com.au	www.coordaus.com.au
	Melbourne	MEL	HDQACXH	slots@coordaus.com.au	www.coordaus.com.au
	Gold Coast	OOL	HDQACXH	slots@coordaus.com.au	www.coordaus.com.au
	Perth	PER	HDQACXH	slots@coordaus.com.au	www.coordaus.com.au
	Sydney	SYD	HDQACXH	slots@coordaus.com.au	www.coordaus.com.au
Level 2	Hobart	НВА	HDQACXH	slots@coordaus.com.au	www.coordaus.com.au
	Norfolk Island	NLK	HDQACXH	slots@coordaus.com.au	www.coordaus.com.au
	Port Hedland	PHE	HDQACXH	slots@coordaus.com.au	www.coordaus.com.au
	Townsville	TSV	HDQACXH	slots@coordaus.com.au	www.coordaus.com.au

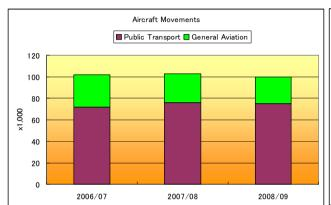
Adelaide Airport (Australia)

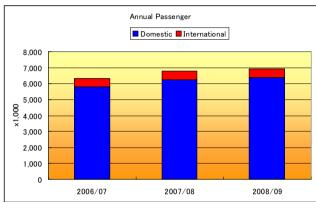


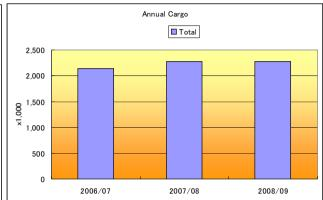


Airport Name	Adelaide Airpo	Adelaide Airport (IATA: ADL, ICAO: YPAD)				
Airport Location	6 km / 3.7 mile	s west of city	centre			
Airport Coordinate	34 56.42S 138	31.5E				
Runways	A runway	A runway 05/23 3,100m (10,171ft)				
	B runway 12/30 1,652m (5,420ft)					
Curfew:	23:00 local – 0	6:05 local				
Passenger Terminal	Terminal 1	Domestic & International Common User Terminal. International Maximum 4 gates, Domestic 8 up to 16 if no Internationals. 14 Gates with Bridges. 12 bussing positions for DH4 to SWM aircraft International Passenger limitation: 800 arriving seats/hr, 650 departing seats/hr				
Airport Parking	1 layover posit	ion up to 744	· ·			

Adelaide Airport (Australia)







	FY (July 1- 30June)	2006/07	2007/08	2008/09
Aircraft Movements	Public Transport	72	76	75
(Thousand)	General Aviation	30	27	25
	Total	102	103	100
Annual Passenger	Domestic	5,805	6,240	6,393
(Thousand)	International	496	542	543
	Total	6,301	6,782	6,936
Annual Cargo	Domestic	n/a	n/a	n/a
(Thousand)	International	n/a	n/a	n/a
	Total	2,142	2,276	2,283

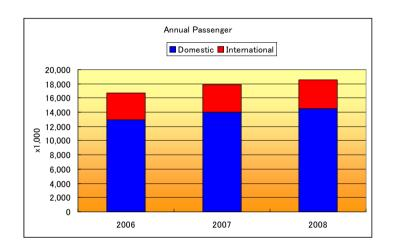
Brisbane Airport (Australia)





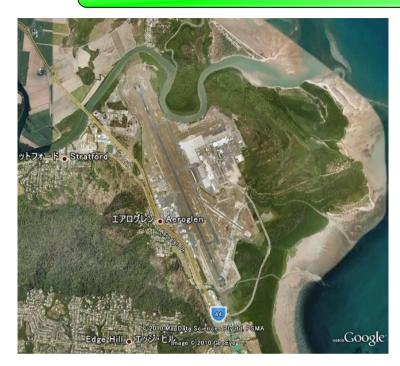
Airport Name	Brisbane Airpo	Brisbane Airport (IATA: BNE, ICAO: YBBN)				
Airport Location	13 km north ea	st of city ce	enter			
Airport Coordinate	27 23.0S 153 0)7.05E				
Runways	A runway	01/19	3,560m (11,680ft)			
	B runway 14/32 1,700m (5,577ft)					
Passenger Terminal	International To	erminal	13/14 (2 A380s or 4 A320s) parking bays, 10 gates have bridges Passenger flow limitation: 2000 arriving seats/hr, 1900 departing seats/hr			
	Domestic Term	ninal	Qantas: 9 gates with bridges, 8 bus positions Virgin Blue: 8 gates with bridges Common User: 2 gates with bridges, 5 walk positions Passenger flow limit for Common User: 900 arriving and 900 departing seats/hr			
Airport Parking	International: 3	International: 3 layover positions, Domestic: 4 layover position				

Brisbane Airport (Australia)



		2006	2007	2008
Aircraft Movements	Domestic	n/a	n/a	n/a
(Thousand)	International	23.722	25.078	26.564
	Total	n/a	n/a	n/a
Annual Passenger	Domestic	12,943	13,972	14,548
(Thousand)	International	3,763	3,922	4,036
	Total	16,706	17,894	18,584
Annual Cargo	Domestic	n/a	n/a	n/a
(Thousand)	International	n/a	n/a	n/a
	Total	n/a	n/a	n/a

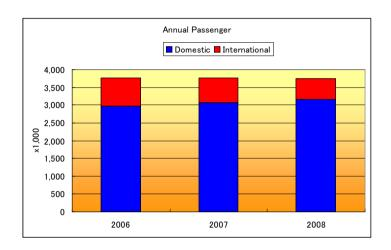
Cairns Airport (Australia)





Airport Name	Cairns Airport	Cairns Airport (IATA: CNS, ICAO: YBCS)				
Airport Location	6km north of ci	ty center				
Airport Coordinate	16 52.29S 145	45.08E				
Runways	A runway	A runway 15/33 3,196m (10,486ft)				
	B runway	12/30	925m (3,035ft)			
Passenger Terminal	International To	erminal	6 gates up to 744 with bridges 2 position up to 767 walk up 2 positions up to DH3 bus			
Domestic Terminal		ninal	5 air bridges 10 positions bus/walk			
Airport Parking	Included in abo	ove	•			

Cairns Airport (Australia)



		2006	2007	2008
Aircraft Movements	Domestic	n/a	n/a	n/a
(Thousand)	International	5,496	9,582	8,212
	Total	n/a	n/a	n/a
Annual Passenger	Domestic	2,967	3,066	3,153
(Thousand)	International	792	702	596
	Total	3,759	3,768	3,749
Annual Cargo	Domestic	n/a	n/a	n/a
(Thousand)	International	n/a	n/a	n/a
	Total	n/a	n/a	n/a

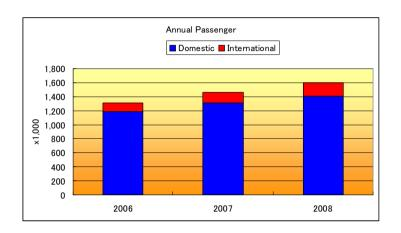
Darwin Airport (Australia)





Airport Name	Darwin Interna	Darwin International Airport (IATA: DRW, ICAO: YPDN)					
Airport Location	7km north eas	t of city cer	nter				
Airport Coordinate	12 24.53S 130	52.36E					
Runways	A runway	A runway 11/29 3,354m (11,004ft)					
	B runway	B runway 18/36 1,524m (5,000ft)					
Passenger Terminal	Terminal 1 Common User International and Domestic. International: 2 Gates up to 744, 1 bridge, 1 walk Passenger Flow limitation: 350 arriving seats and 200 departing seats/ Domestic: 10 gates, 3 bridges and 7 walk						
Airport Parking	Included in abo	ove	•				

Darwin Airport (Australia)



		2006	2007	2008
Aircraft Movements	Domestic	n/a	n/a	n/a
(Thousand)	International	4.662	4.080	5.910
	Total	n/a	n/a	n/a
Annual Passenger	Domestic	1,186	1,312	1,409
(Thousand)	International	127	151	188
	Total	1,313	1,463	1,597
Annual Cargo	Domestic	n/a	n/a	n/a
(Thousand)	International	n/a	n/a	n/a
	Total	n/a	n/a	n/a

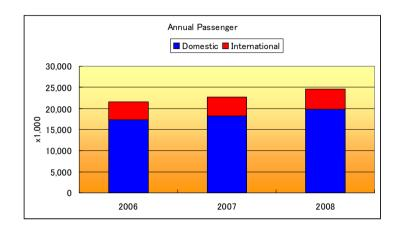
Melbourne Airport (Australia)





Airport Name	Melbourne Airp	Melbourne Airport (IATA: MEL, ICAO: YMML)					
Airport Location	19km north we	est of city ce	nter				
Airport Coordinate	37 40.24S 144	50.36E					
Runways	A runway	16/34	3,657m (11,998ft)				
	B runway	09/27	2,286m (7,500ft)				
Passenger Terminal	Terminal 1		Domestic services for Qantas Group airlines 15 gates with bridges, 4 gates (walk) up to DH4				
	Terminal 2		22 gates up to 4 388, 3 Freight positions Passenger Flow Limitation: 2300 arriving and 2515 departing seats/hr				
	Terminal 3		Virgin Blue and Regional Express, 12 single aerobridges and 8 parking bays (walk)				
	Terminal 4 Tiger Australia, 5 positions (walk)						
Airport Parking	International: 9	International: 9 layover positions					

Melbourne Airport (Australia)



		2006	2007	2008
Aircraft Movements	Domestic	n/a	n/a	n/a
(Thousand)	International	22,746	23,290	25,090
	Total	n/a	n/a	n/a
Annual Passenger	Domestic	17,277	18,185	19,835
(Thousand)	International	4,291	4,565	4,732
	Total	21,568	22,750	24,567
Annual Cargo	Domestic	n/a	n/a	n/a
(Thousand)	International	n/a	n/a	n/a
	Total	n/a	n/a	n/a

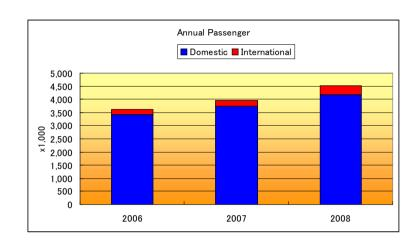
Gold Coast Airport (Australia)





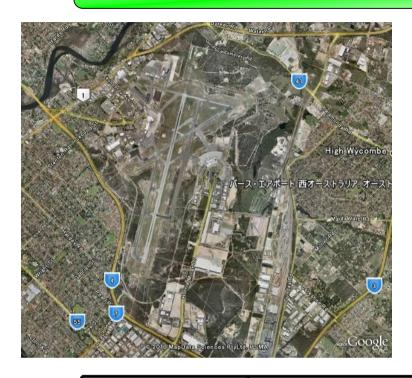
Airport Name	Gold Coast Airport, or	Gold Coast Airport, or Coolangatta Airport, (IATA: OOL, ICAO: YBCG)				
Airport Location	90km south east of Bri	isbane city c	center			
Airport Coordinate	28 09.54S 153 30.18E					
Runways	A runway	A runway 14/32 2,342m (7,684ft)				
	B runway	B runway 17/35 582m (1,909ft)				
Curfew	23:00 local to 06:00 lo	cal				
Passenger Terminal	Main Terminal (Domestic and interna	tional flights	International: 3 positions up to 333 (walk), 2 positions up to 321 (walk) Passenger Flow Limitation: 1200 arriving and 1200 departing seats/hr Domestic: 8 gates (walk)			
	Terminal 2	Terminal 2 Tiger Australia, 3 positions (walk)				
Airport Parking	Included in above					


Gold Coast Airport (Australia)



		2006	2007	2008
Aircraft Movements	Domestic	n/a	n/a	n/a
(Thousand)	International	1.966	1.826	3.004
	Total	n/a	n/a	n/a
Annual Passenger	Domestic	3,423	3,736	4.184
(Thousand)	International	193	211	339
	Total	3,616	3,947	4,523
Annual Cargo	Domestic	n/a	n/a	n/a
(Thousand)	International	n/a	n/a	n/a
	Total	n/a	n/a	n/a

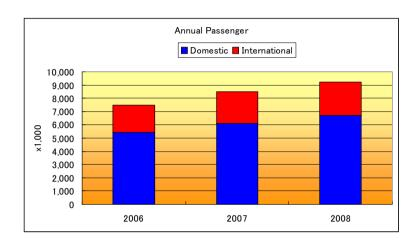
Perth Airport (Australia)





Airport Name	Perth Airport (IATA: PER, ICAO: YPPH)					
Airport Location	11km east of c	ity center				
Airport Coordinate	31.56.10S 115	.57.30E				
Runways	A runway	A runway 03/21 3,444m (11,299ft)				
	B runway 06/24 2,163m (7,096ft)					
Passenger Terminal	Terminal 1		International terminal located eastern side of airport - 6 gates Passenger Flow Limitation: 1100 arriving and 900 departing seats/hr			
	Terminal 2	Terminal 2 Qantas Domestic – 9 gates (3 bridges)				
	Terminal 3 Common User domestic terminal, 4 gates (2 bridges, 2 walk)					
Airport Parking	11 layover and	bus position	s next to Terminal 2			

Perth Airport (Australia)



		2006	2007	2008
Aircraft Movements	Domestic	n/a	n/a	n/a
(Thousand)	International	10,892	12,910	14,952
	Total	n/a	n/a	n/a
Annual Passenger	Domestic	5,430	6,105	6,705
(Thousand)	International	2,035	2,374	2,533
	Total	7,465	8,479	9,238
Annual Cargo	Domestic	n/a	n/a	n/a
(Thousand)	International	n/a	n/a	n/a
	Total	n/a	n/a	n/a

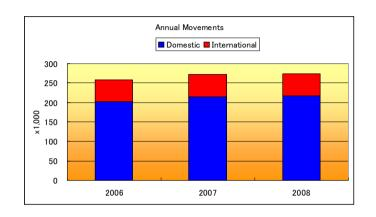
Sydney Airport (Australia)

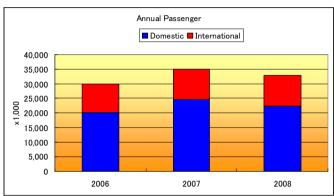




Airport Name	Sydney Airpo	Sydney Airport (Kingsford Smith Airport) (IATA: SYD, ICAO: YSSY)			
Airport Location	9km south we	est of city cent	er		
Airport Coordinate	33 56.46S 15	1 10.38E			
Runways	A runway	A runway 16R/34L 3,962m (12,999ft) Hourly movement cap: 80 movements, no more than 50 arrival			
	B runway	B runway 16L/34R 2,438m (7,999ft)			
	C runway 07/25 2,530m (8,301ft)				
Curfew	23:00 local to	23:00 local to 06:05 local, no departures from runways 34 after 22:45			
Passenger Terminal	Terminal 1	Terminal 1 31positions, 22 with bridges 9 bussing Passenger Flow limitation: 6210 arriving and 5400 departing seats/hr.			
	Terminal 2	Terminal 2 Common User Terminal: 38 positions, 9 with bridges 29 bus or walk Passenger Flow Limitation: 2800 arriving seats and 2520 departing seats/hr			
	Terminal 3 Qantas Domestic Terminal, 16 positions, 14 bridges, 2 bus				
Airport Parking	Layover park	ing positions: I	International 7 plus 2 dedicated freighter positions, Domestic Common User 6 positions		

Sydney Airport (Australia)





		2006	2007	2008
Aircraft Movements	Domestic	202.248	214.534	216.448
(Thousand)	International	54.884	57.656	57,218
	Total	257.132	272.2	273.666
Annual Passenger	Domestic	20,119	24,585	22,348
(Thousand)	International	9,866	10,378	10,553
	Total	29,985	34,963	32,901
Annual Cargo	Domestic	n/a	n/a	n/a
(Thousand)	International	n/a	n/a	n/a
	Total	n/a	n/a	n/a

Hobart Airport (Australia)





Airport Name	Hobart International Airport (IATA: HBA, ICAO: YMHB)					
Airport Location	15km north east	of city cent	er (Hobart), Tasmania			
Airport Coordinate	42 50.10S 147 3	42 50.10S 147 30.32E				
Runways	A runway	A runway 12/30 2,251m (7,390ft)				
Passenger Terminal	International Ter	International Terminal At present the Terminal is used for domestic arrivals and occasional charter airline flights				
	Domestic Terminal 4 parking bays for narrow-body (Boeing 737/Airbus A320-sized) aircraft					
Airport Parking						

Hobart Airport (Australia)

		2006	2007	2008
Aircraft Movements	Domestic			
(Thousand)	International			
	Total			
Annual Passenger	Domestic	1,618	1,664	1,831
(Thousand)	International			
	Total	1,618	1,664	1,831
Annual Cargo (Thousand)	Domestic			
	International			
	Total			

Norfolk Island Airport (Australia)





Airport Name	Norfolk Island	Norfolk Island international Airport (IATA: NLK, ICAO: YSNF)					
Airport Location	The only airpo	The only airport on Norfolk Island, an external territory of Australia.					
Airport Coordinate	29 02.30S 16	29 02.30S 167 56.20E					
Runways	A runway	A runway 11/29 1,950m (6,398ft)					
	B runway	B runway 04/22 1,435m (4,708ft)					
Passenger Terminal	Terminal 1	Terminal 1					
Airport Parking		<u> </u>					

Norfolk Island Airport (Australia)

		2006	2007	2008
Aircraft Movements	Domestic			
(Thousand)	International			
	Total			
Annual Passenger	Domestic			
(Thousand)	International			
	Total			
Annual Cargo (Thousand)	Domestic			
	International			
	Total			

Port Hedland Airport (Australia)





Airport Name	Port Hedland In	Port Hedland International Airport (IATA: PHE, ICAO: YPPD)					
Airport Location	9km south east	of city cente	er -				
Airport Coordinate	20 22.40S 118 3	20 22.40S 118 37.35E					
Runways	A runway	A runway 14/32 2,500m (8,202ft)					
	B runway	B runway 18/36 1,000m (3,281ft)					
Passenger Terminal	Terminal 1						
Airport Parking		-					

Port Hedland Airport (Australia)

		2006	2007	2008
Aircraft Movements	Domestic			
(Thousand)	International			
	Total			
Annual Passenger	Domestic			
(Thousand)	International			
	Total			
Annual Cargo	Domestic			
(Thousand)	International			
	Total			

Townsville Airport (Australia)





Airport Name	Townsville Airport (IATA: TSV, ICAO: YBTL)					
Airport Location	6km west of city center					
Airport Coordinate	19 15.09S 146 45.55E					
Runways	A runway	01/19	2,438m (7,999ft)			
	B runway	07/25	1,100m (3,609ft)			
Passenger Terminal	Terminal 1		Domestic Terminal for Australian domestic and regional airlines			
Airport Parking						

Townsville Airport (Australia)

		2006	2007	2008
Aircraft Movements (Thousand)	Domestic			
	International			
	Total			
Annual Passenger (Thousand)	Domestic			1,412
	International			
	Total			1,412
Annual Cargo (Thousand)	Domestic			
	International			
	Total			